

EBERHARD KARLS

UNIVERSITÄT

TÜBINGEN



DER WISSENSCHAFTEN





Rekonstruktion pleistozäner Uferlinien des Lake Manyara (Tanzania) mittels Fernerkundung

Felix Bachofer, Geraldine Quénéhervé, Michael Märker, Volker Hochschild

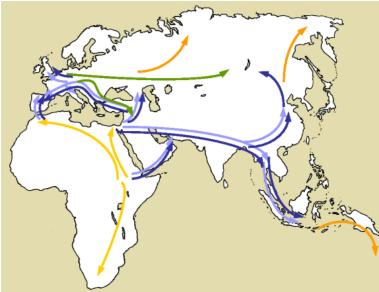
Department of Geography



The ROCEEH project

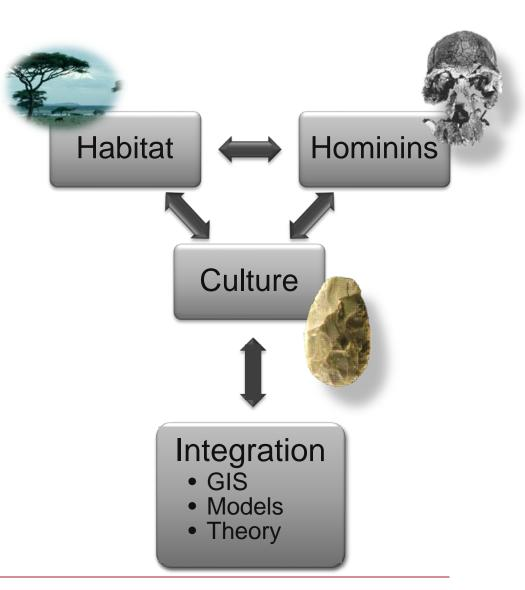
Spatial expansion:

- of habitats
- of organisms
- of artefacts

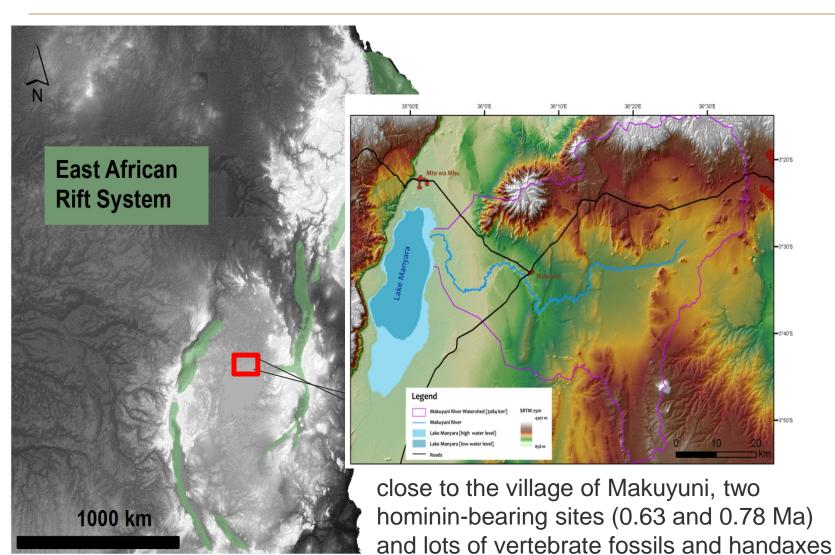


Expansion of behavioral potential:

- biological
- cognitive
- cultural








from different periods were found



Existing datings from published literature

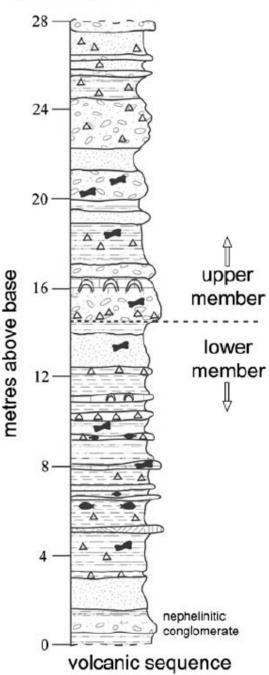
Authors	Methods	Age / years
Casanova & Hillaire- Marcel 1992	C14 and U/Th (stromatolites)	Ca. 25,000
Casanova & Hillaire- Marcel 1992	C14 and U/Th (stromatolites)	Ca. 90,000
Schwartz et al. 2012	40Ar/39Ar (tuffs)	Ca. 633,000

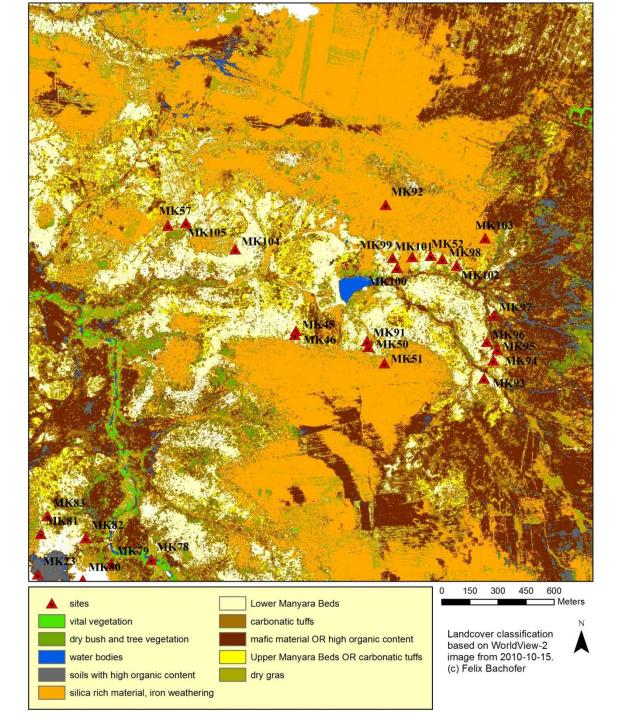
MANYARA BEDS



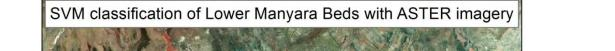
metres above base

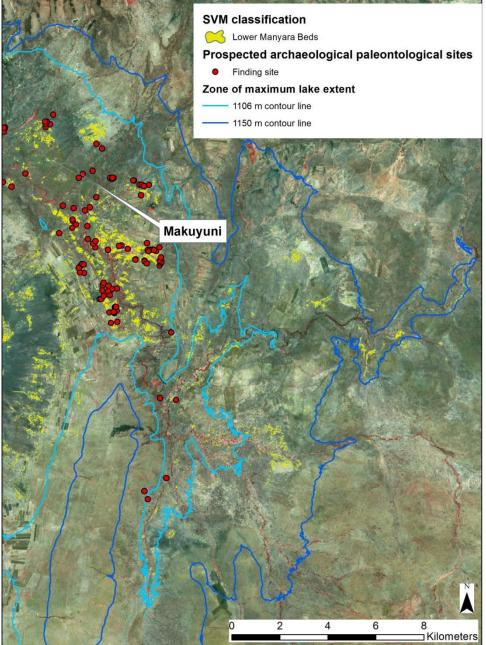
MANYARA BEDS














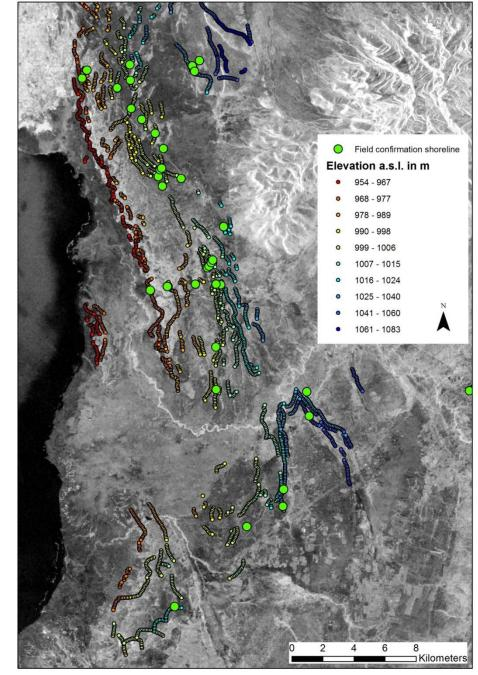
Stromatolites, oncolites and paleo-shoreline







TerraSAR-X StripMap (HH; σ^0) 2011-09-11; Ascending; right looking



ALOS PALSAR (HH; σ⁰) 2008-05-24



- Data integration from DEMs, RS and fieldwork is very useful and leads to additional information for archaeological site distribution and lake extent analysis
- SAR data proved to successfully delineate morphological distinct forms
- Datings of stromatolite samples will be compared with datings from adjacent Lake Natron
- Lake level fluctuations in the Pleistocene can be detected and will be correlated with climate reconstruction analysis from East Africa



Thank you.

Felix Bachofer Phone: +49 7071 29-77528 Felix.Bachofer@uni-tuebingen.de

Department of Geography Ruemelinstr. 19-21 72070 Tuebingen · Germany